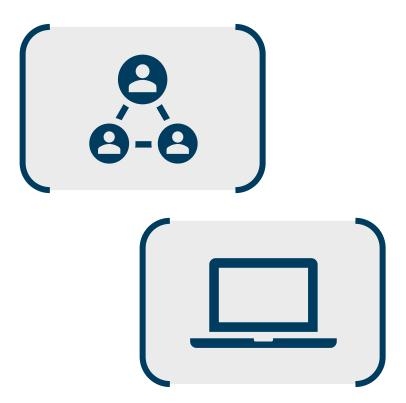
CAC MEETING #1





Welcome

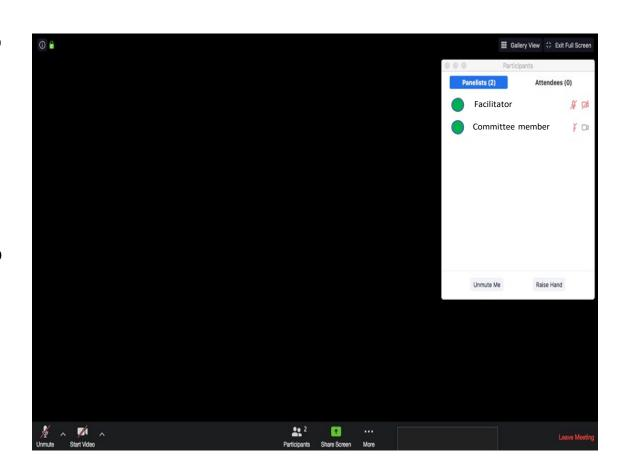
- » Introductions
- » Zoom review





Zoom Review

- » Please use headphones to reduce background noise.
- » Make sure your name is spelled correctly. To do that, click on participants at the bottom center. It will open the top right pane. You will see a blue box that says rename. If you need to update your name, that is where you do it.
- » When I call on a CAC members, you will need to unmute click on the microphone at the bottom left to be heard.





Technical Information

- » We will be recording the entire meeting. What you say is part of the public record. The recording will be made available for public review next week.
- » Community members, you are welcome to email your public comments to us at info@I5RoseQuarter.org with the subject line CAC Public Comments.

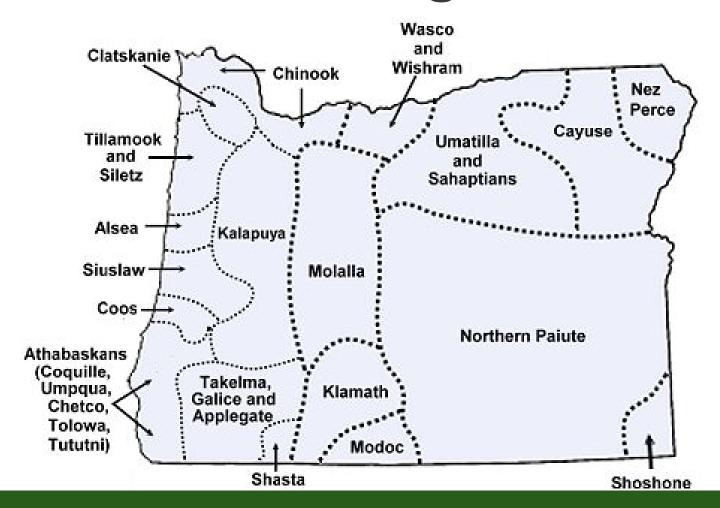
Ray is our tech helper. Please text/call him at: 253-241-0131

Agenda

- » Land Acknowledgement
- » Reflection Questions
- » Discuss/Adopt Agreements
- » Project Context
- » Design 101: The Ask
- » Committee Charter
- » Next Steps
- » Public Comments
- » Adjourn



Land Acknowledgment



REFLECTION QUESTIONS





Reflection Questions

- 1 What did you learn from the last meeting?
- 2 How can it help us move forward?
- What do you need to stay engaged while going through this process?

MEETING AGREEMENTS



Meeting Agreements

- » Listen, believe, and reflect
- » Accept non-closure for the moment
- » Speak your own truth with compassion
- » Listen to understand; don't listen to respond
- » Value and celebrate each other's experiences
- » Open hearts + open minds → Exploration of Possibilities
- » Make space, then take space; be concise
- » Bring your best thinking into the room
- » Attack the problem, not the person
- » Disagreement, frustration, and differences of opinion are acknowledged, explored, and addressed
- » Any others?

PROJECT CONTEXT





Project Process and the CAC



Where we've been



Where we are





Where we're going

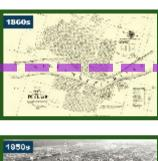


Project Area History



Where we've been















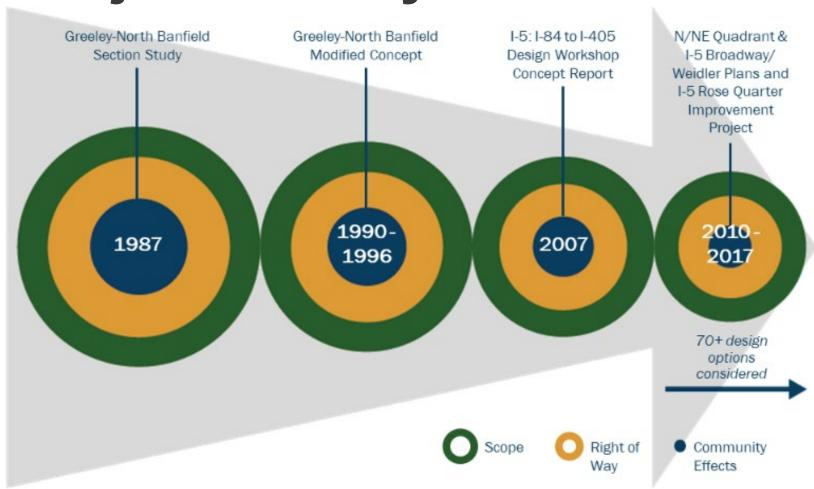








Project History





Project History



Project Opportunities

- Restore community connections
- Build partnerships and community trust
- Intentional engagement



Reasons for the Project

- Top traffic bottleneck in the State, 19th worst freight bottleneck in the nation
- Multimodal community connections
- Safety concerns on I-5 and local streets

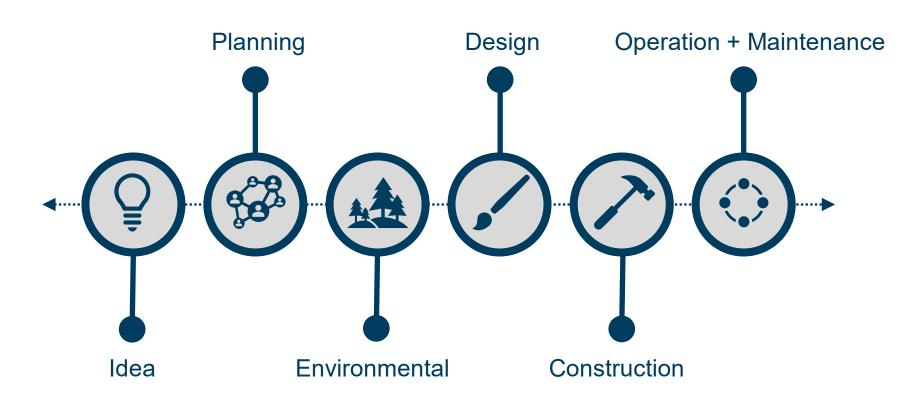


Oregon House Bill 2017

- Oregon Legislature passed HB 2017 in 2017
- I-5 Rose Quarter Improvement Project: funds project design and construction
- \$30 million per year starting in 2022



A Project's Lifecycle







Where we are





This Project's Timeline






Where we're going



Highway Covers







I-5 Mainline

Clackamas Pedestrian and Bicycle Crossing





Who's Who? - Committees

Decision Maker

Oregon Transportation Commission

Advisor

Executive Steering Committee

Community Advisory Committee

Community Opportunity Advisory Committee

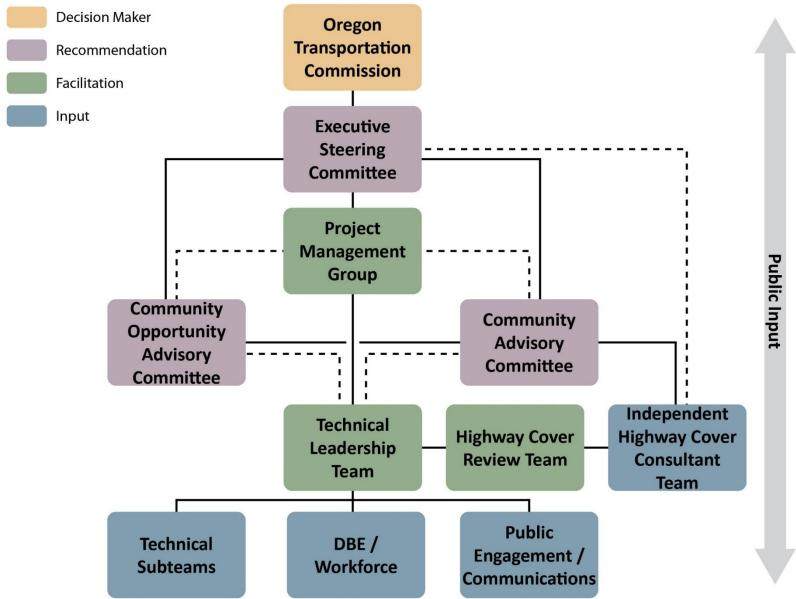
Other Teams/Groups

Facilitation

- Project Management Group
- Highway Cover Review Team
- Technical Leadership Team

Input

- Independent Highway Cover
 Consultant Team
- Technical Subteams
- DBE/Workforce
- Public Engagement +
 Communications



ESC Partner Agencies









N/NE Community
Development Initiative











OREGON STATE BUILDING TRADES COUNCIL





Williams and Russell Project



DESIGN 101





Key Project Objectives



Catalyst for economic growth



Reconnected Lower
Albina area to support
economic growth and
future redevelopment



Safer and more reliable I-5



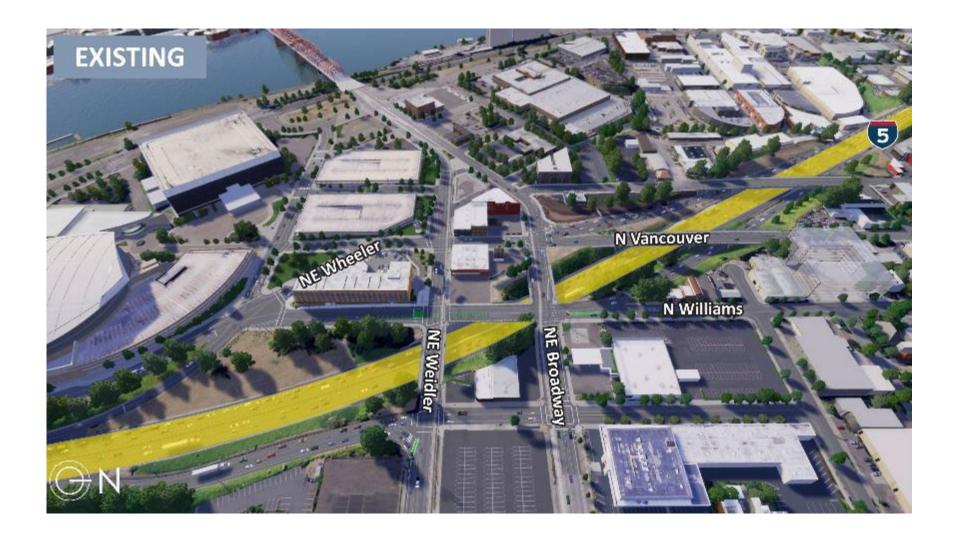
Better I-5 traffic conditions with wider shoulders and dedicated on- and off-ramp lanes




A better-connected community

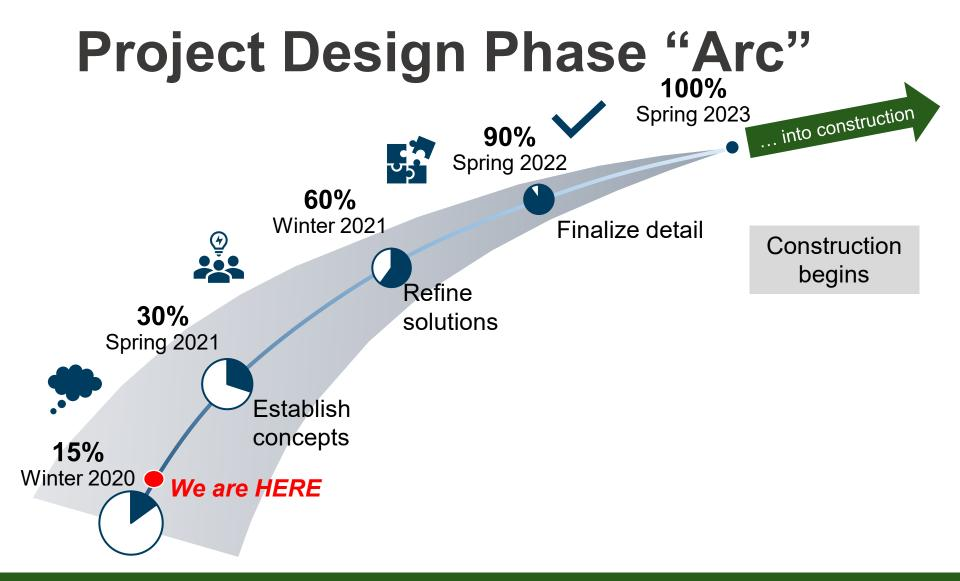


Better, safer, and more direct pedestrian, bike, streetcar, and bus lanes



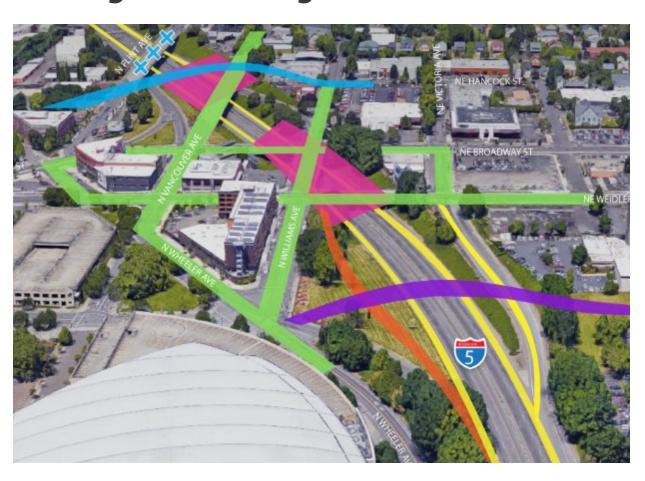








Major Project Elements



- 1 Highway Covers
- 2 Hancock/Dixon Crossing
- 3 Multimodal Local Street Improvements
- 4 Clackamas Pedestrian and Bicycle Crossing
- 5 Highway Transition Zone Treatments
- Highway
 Undercrossings
 (at Russell, Multnomah,
 Rose Quarter Transit
 Center, and Lloyd Blvd)



Major Project Elements that Need CAC's Guidance

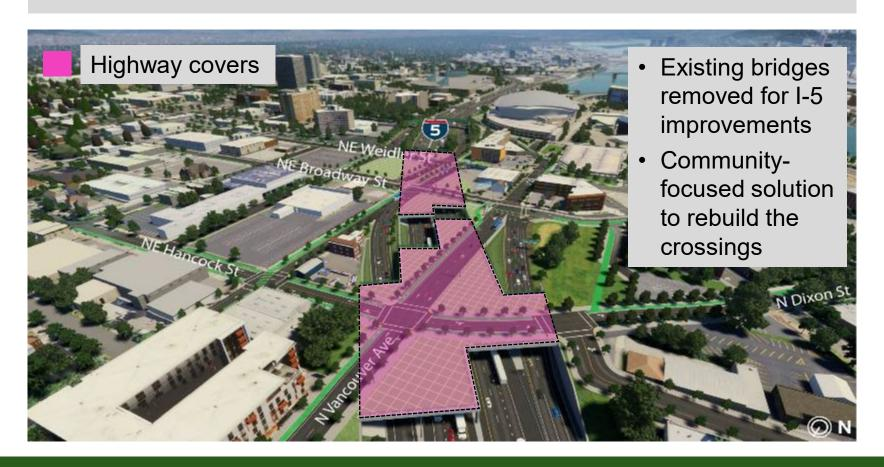


CAC Topics per Design Phase

Project Element	Now - 30% (ID Concepts) by Spring 2021		30% - 60% (Refined Solutions) Spring-Winter2021	•	60% - 90% (Final Details) Winter2021—Spring2022		90% - 100% 🔯 (Final Approvals) Spring2022–Spring2023
1 Highway Covers	Possible cover uses	•	Scale of potential development Cover shape Urban design elements	•	Cover details Landscaping and aesthetic features	•	Final permits and approvals
Hancock/Dixon Crossing	Possible street space usesOpen space uses	•	Vehicle lanes, parking, sidewalks, bikes, and plantings solutions	•	Streetscape design Landscaping and aesthetic features	٠	Final permits and approvals
Multimodal Local Street Improvements	Possible street space uses	•	Vehicle lanes, parking, sidewalks, bikes, and planting solutions	•	Streetscape design Landscaping and aesthetic features	•	Final permits and approvals
Clackamas Pedestrian and Bicycle Crossing	Bridge shape, size, and location	•	Bridge shape Entrance and exit touch- down plazas	•	Bridge color, texture, lighting, and railings Bridge name	•	Final permits and approvals
Highway Transition Zone Treatments	Range of feasible concepts	•	Property impacts Landscaping and wall treatments	•	Soundwalls and landscaping details Construction preferences	•	Final permits and approvals
Highway Undercrossings	Range of feasible concepts	•	Vehicle lanes, parking, sidewalks, bikes, and planting concepts	•	Placemaking elements Aesthetic details	•	Final permits and approvals



Advise on how to use the available spaces on the highway covers





Advise on how to design the sidewalks, paths and adjacent spaces






Advise on how to configure the pedestrian, bicycle & transit spaces





Advise on how the bridge should look and fit into the community

- Clackamas pedestrian and bicycle crossing
- Provides a new separate bridge over I-5 for people that walk and bike
- Creates better pedestrian and bike connections between neighborhoods
- Encourages the use of alternative forms of transportation
- Offers Green Loop connection



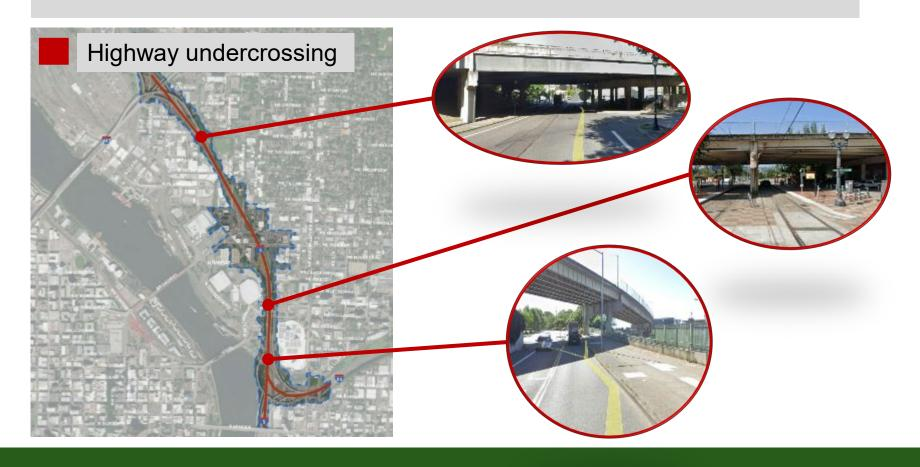


Advise on how the highway's edges can transition into the urban context



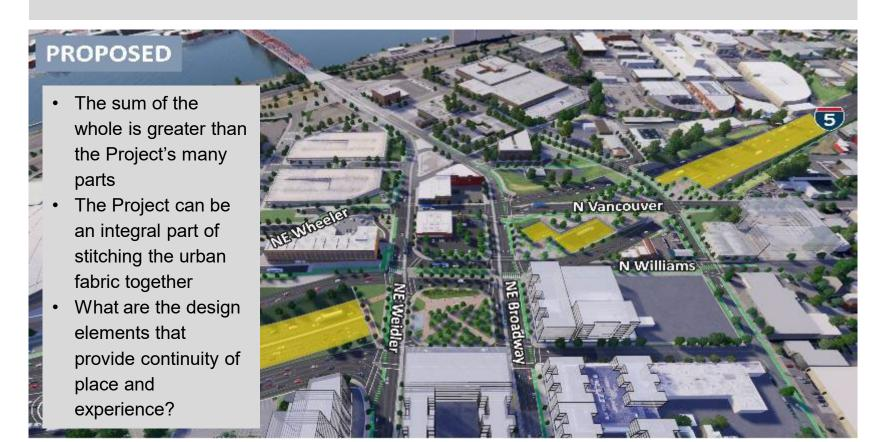


Advise on treatments that enhance the human experience





Advise on unifying features that reflect the community's values



The Ask for CAC Members

- Advise on how to use the available spaces on the highway covers
- Advise on how to design the sidewalks, paths and adjacent spaces
- Advise on how to configure the bicycle, pedestrian & transit spaces
- 4 Advise on how the bridge should look and fit into the community
- 5 Advise on how the highway's edges can transition into the urban context
- 6 Advise on treatments that enhance the human experience
- Advise on unifying features that reflect the community's values

COMMITTEE CHARTER





Committee Charter

- Purpose & Authority: Community advice
- Attempt consensus, if possible
- ODOT's Goal: Project team hears directly from CAC to understand community concerns, values, perspectives
- ODOT will demonstrate how CAC input meaningfully informs project decisions

NEXT STEPS





Next Steps

- Adopt Charter at next meeting
- Virtual Walking Tour
- Design 201
- Appoint representatives to ESC & COAC
- Independent Highway Cover Assessment

PUBLIC COMMENTS





Public Comments are Welcome

- You have up to 60 seconds to speak
- Please raise your hand so Susan can unmute you when she calls on you
- Please speak about today's topic
- Use info@I5RoseQuarter.org with "CAC Public Comment" in subject line to provide comment, too

THANK YOU!

www.i5RoseQuarter.org

